# Analysis of Multimodal Capacity Expansion

Using NVTA's Regional and Local Distribution Revenues

May 11, 2023

Presented by:

Sree Nampoothiri, PhD., AICP., Sr. Transportation Planner Northern Virginia Transportation Authority





#### **Purpose**



- 1. Provide new insights regarding how NVTA's revenues are used for multimodal infrastructure enhancements through a comprehensive and consistent analysis of added linear infrastructure (lane miles).
- 2. Complement project status information shown on NVTA's NoVA Gateway dashboard.



#### **Scope of the Analysis**



- Modes analyzed:
  - Active Transportation, which includes:
    - Bike-only facilities
    - Pedestrian-only facilities
    - Shared bike/pedestrian facilities
  - Roadway
  - Dedicated Transit Lane
- Multimodal capacity expansion considered:
  - Projects that add NEW linear infrastructure



#### **Scope of the Analysis**



• Both Regional Revenues (70%) and committed Local Distribution Revenues (30%) are considered

Revenue breakdown	Funding years	Projects with new added linear feature/ Total projects	Funding on projects with new added linear feature/Total funding
Regional Revenues (70%)	FY2014-2027	50 / 122	\$1.98B / \$3.121B
Local Distribution Revenues (30%)	FY2014-2022	89 / 257	\$0.20B / \$0.615B
<b>Total Investments</b>		139 / 379	\$2.18B / \$3.736B

• All 9 member jurisdictions and the 5 towns are included in the analysis

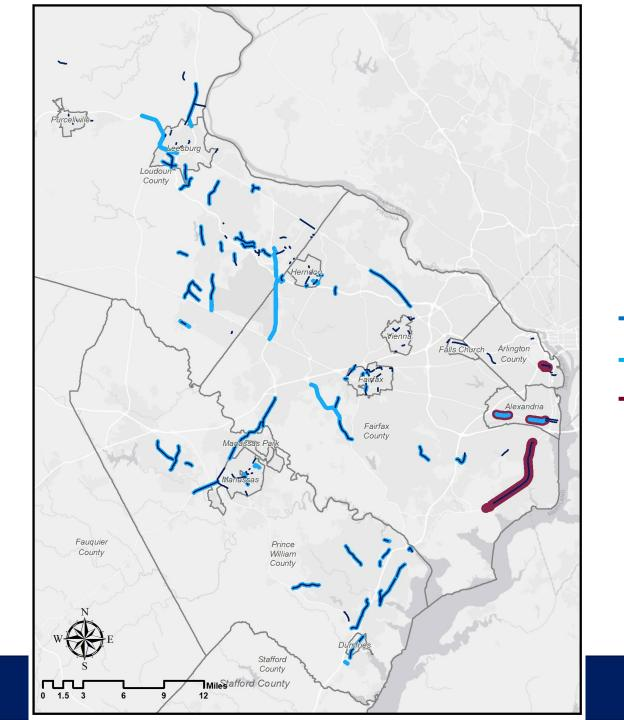


#### **Analytical Approach**



- Project data collated by NVTA staff using NVTA's project records. e.g., NVTA funding programs, Joint Commission on Transportation Accountability (JCTA) reports
- Cross-verified with latest information on jurisdictional project websites
- GIS-based analysis to calculate linear infrastructure features by NVTA staff
- Project data verified by jurisdictional staff
- Data synthesis and internal review







Active Transportation

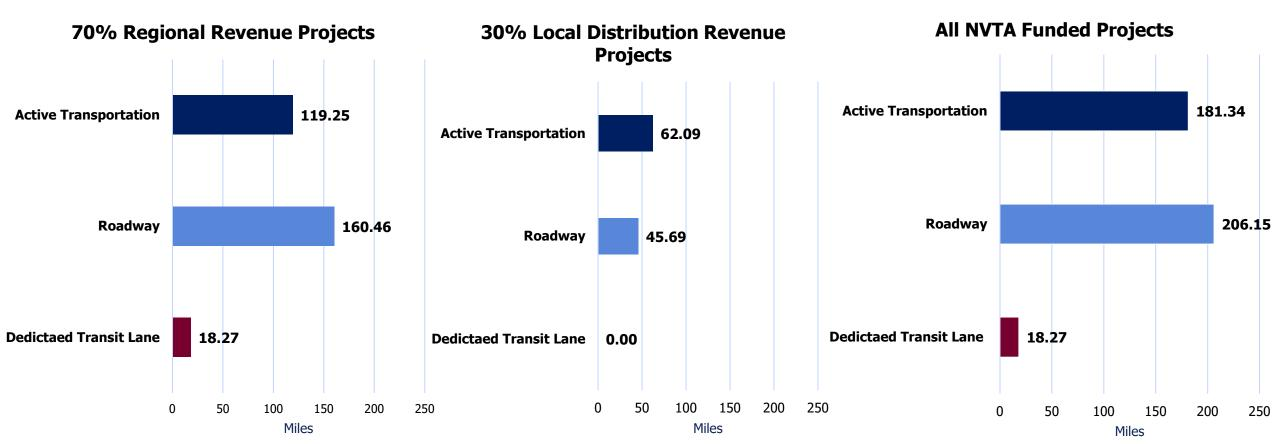
---- Roadway

Dedicated Transit Lane



# Added Multimodal Linear Feature (Lane Miles)

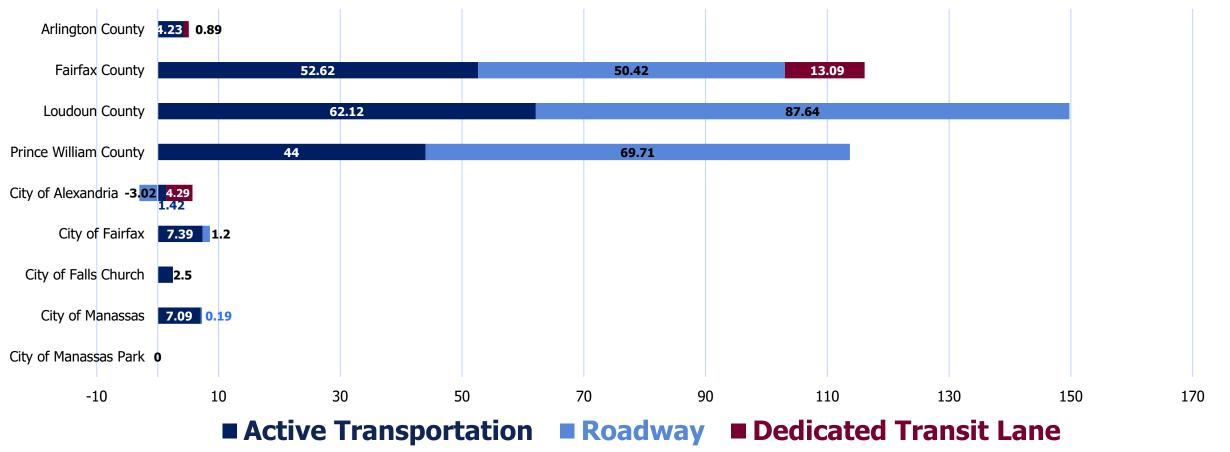






### All NVTA-funded Projects: Added Multimodal Linear Features (Lane Miles) by Jurisdiction







## **Key Takeaways**



NVTA's and member jurisdictions' investments in multimodal options is key to ensuring a balanced transportation network that reflects the needs of a diverse region, and in meeting NVTA's goals and Core Values.

- NVTA's Regional Revenues (70%) and Local Distribution Revenues (30%) are being used by member jurisdictions (including towns) to add multimodal linear transportation infrastructure.
- Added active transportation/dedicated transit infrastructure lane miles are approximately equal to the number of added roadway lane miles.
- This analysis will be incorporated to NoVA Gateway dashboard enhancements in FY2024.